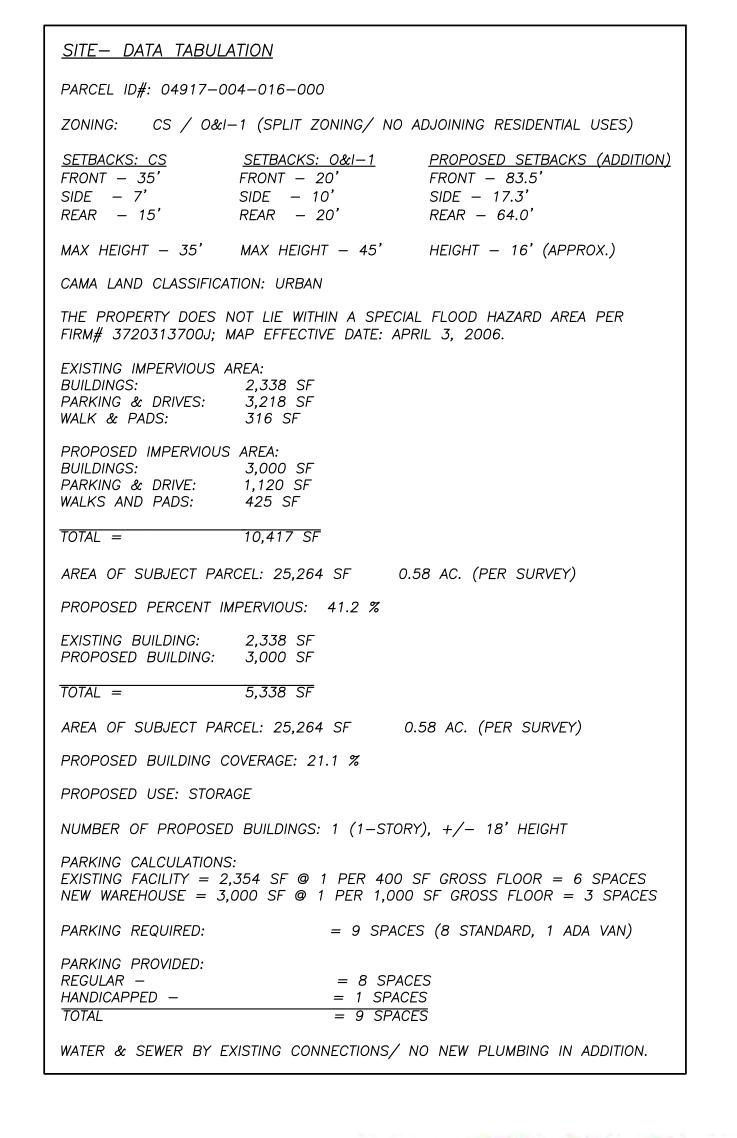


ZEME, LLC STORAGE ADDITION 44 DARLINGTON AVENUE WILMINGTON, NC MAY, 2016

	NUMBER	TITLE
XX/XX/XX	_	TITLE SHEET
XX/XX/XX	C-001	LEGEND, ABBREV., & GENERAL NOTES
XX/XX/XX	C-101	EXISTING CONDITIONS
XX/XX/XX	C-102	DEMOLITION & TREE REMOVAL PLAN
XX/XX/XX	C-201	ZONING COMPLIANCE PLAN
XX/XX/XX	C-241	SITE IMPROVEMENTS & GRADING PLAN
XX/XX/XX	D-101	STANDARD CITY DETAILS
XX/XX/XX	D-102	CIVIL / SITE DETAILS

FOR EACH OPEN UTILITY CUT OF CITY STREETS, A \$325 PERMIT SHALL BE REQUIRED FROM THE CITY PRIOR TO OCCUPANCY AND/ OR PROJECT ACCEPTANCE.	Public Services • Engineering Division APPROVED DRAINAGE PLAN Date: Permit # Signed:	PRELIMINARY PLAN ISSUED FOR AGENCY REVIEW
	APPROVED CONSTRUCTION PLAN NAME DATE PLANNING TRAFFIC FIRE	





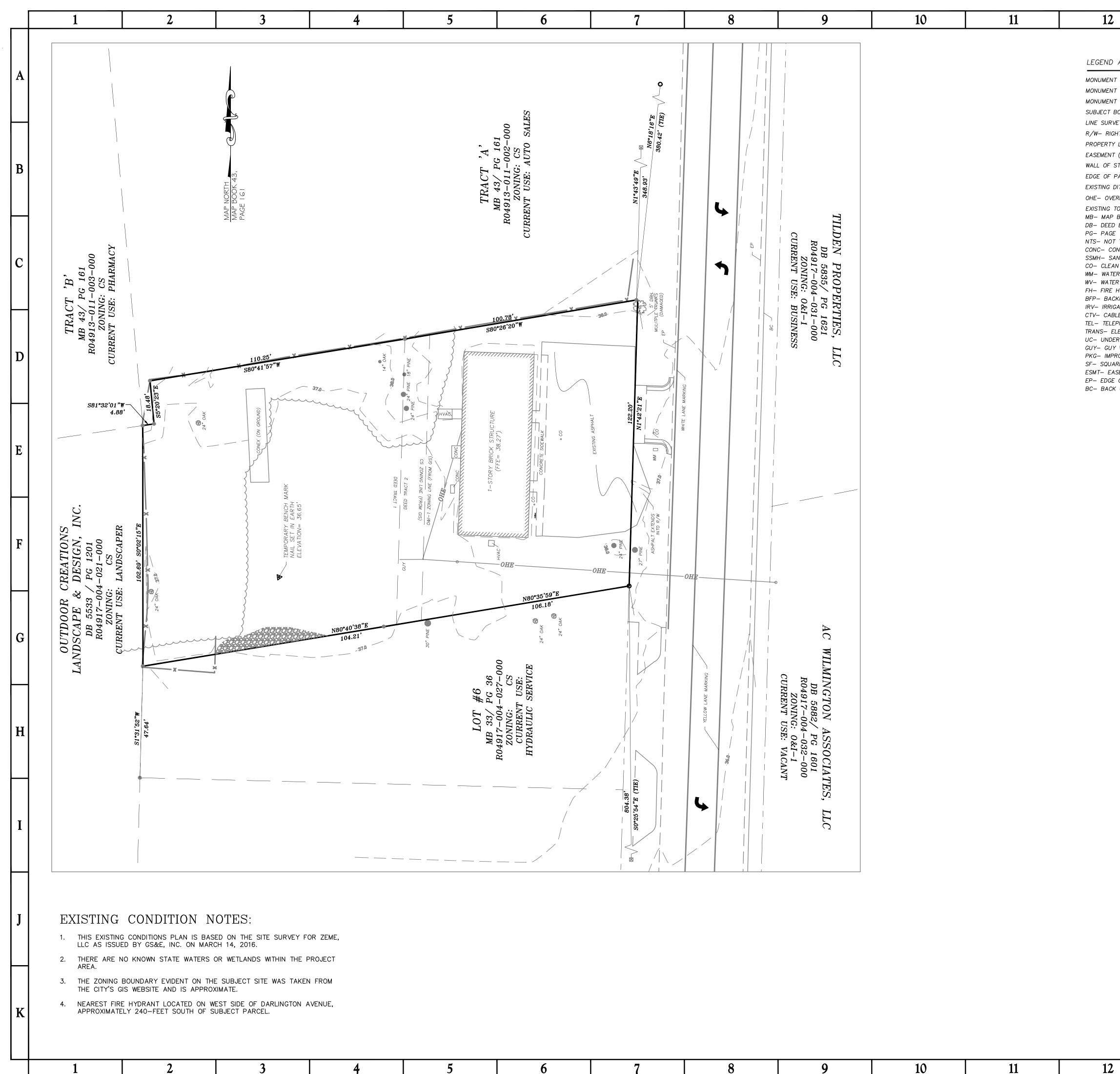


A GENERAL NOTES 1 PROLET: 44 DAM NERO AVIAL: SIGNAL ADDID. NE PARAMETER VARIA WARAGINA, VS 2005 B ONNER: 770-10 MARAGINA, VS 2005 WARAGINA, VS 2005 B ONNER: 770-10 MARAGINA, VS 2005 WARAGINA, VS 2005 C ONNER: 770-10 MARAGINA, VS 2005 SIG-222-356 C ONNER: CONTROL (VSIN, FLS. FE ONNER): (VSIN, FLS. FE	
B ONLES: CALL DIA VANUE, WILMAGION, NO 28403 C CONLES: CALL, CONLEX, CONLEX, LYONS, PLS, PL CONLEXI: C CONLES: CALL DIA VALUE, WILMAGION, NO 28408 D 2. PARCEL DIA VALUE, WILMAGION, NO 28408 D 3. ALECONSTRUCTOR MASTAL, CALUE, AND 2004 CALUE, WILMAGION, NO 28408 D 3. ALECONSTRUCTOR MASTAL, CALUE, AND 2004 CALUE, WILMAGION, NO 28408 E 4. ALECONSTRUCTOR MASTAL, CALUE, AND 2004 CALUE, WILMAGION, NO 28408 <	
B OWNER: ZEMELLIC CONTRACT, US, TANANY AGNOLD CONTRACT, US, TANANY AGNOLD CONTRACT, US, NO, 202403 910–784–7843 C OWNER: CSUE (N, NO 20403 910–784–7843 C OWNER: CSUE (N, NO 20403 910–784–7843 C OWNER: CSUE (N, NO 20403 910–784–7864 D OWNER: CSUE (N) (N) (NO SARE 910–784–7864 D 2 PARCELLID & CONTRUCTORS, PLS, PL PO BOX 16110 PL OON AGE: CONTRUCTORS, PLS, PL PO BOX 16110 D 2 PARCELLID & CONTRUCTORS, PLS, PL PO BOX 16110 PL OON AGE: PL OON AGE: PL OON AGE: D 2 PARCELLID & ROMERCING METHONS, PLS, PL PO BOX 16110 PL OON AGE: PL OON AGE: PL OON AGE: PL OON AGE: D 2 PARCED ID BOX 16110 DON PARCED CONTRUCTORS PL OON AGE:	
C CONTROL CONT	
CONTACT: CONTR LYONS, P.S., PE PO 05 05: 16**0 WILMING YON, NC 28408 SID - 724-2-3560 SID - 724-2-3560 D 2. PARCEL ID #: R04917-004-018-000. 3. ACREAGE: DISTURED AREA = APPROX. 6.000 SF 4. PROJECT IS LOCATED IN NEW HANOVER COUNTY, NORTH CAROLINA. REFERENCE DEED BOOK PAGE 1318. 5. ALL CONSTRUCTION MUST CONFORM WTH APPROVED LAND DEVELOPMENT PORMTS, LOCAL S PEDERAL LAW AND REQUEREMENTS OF THE NORTH CAROLINA. REFERENCE DEED BOOK PAGE 3018. 6. NOTFY INSPECTOR 24 HOURS PRIOR TO CONSTRUCTION. 7. OFF-STREET PARKING SHALL BE PROVIDED AND MAINTAINED THROUGHOUT CONSTRUCTION. 8. FORMULA WAY ADJACCHT TO THE PROJECT IS PUBLIC AND ONLY WORK REDURED TO CONFERENCE DE MEGOTOMENTS S ALTORAZED WITHIN THE REST-OF-WAY. 9. RIGHT-OF-WAY ADJACENT TO THE PROJECT IS PUBLIC AND ONLY WORK REDURED TO COMPRENENTS OF THE CITY OF WILMINGTON'S CHECKL, LODGE, SEDMINATION & REGORD D OHOMANCE, THE CITY OF WILMINGTON'S CHECKL, LODGE, SEDMINATION & REGORD D OHOMANCE, THE CITY OF WILMINGTON'S CHECKL, LODGE, SEDMINATION & REGORD D OHOMANCE, THE CITY OF WILMINGTON'S CHECKL, LODGE, SEDMINATION & REGORD D OHOMANCE, THE CITY OF WILMINGTON'S CHECKL, LODGE, SEDMINATION & REGORD ALL OR RECULATIONS OF THE NORTH ALL ON BE EDVELOPMENT AND REALACCEMENT OF THE NORTH'S CHECKL, CONTROL CONTON CONTROL MEDICAL DAVE REPORTED PLANT AND DRALAGE ACTIVITES WILL AND SEDMINT CONTROL MEDICAL DAVE REPORTED PLANT. G WICH REALES PLANS BOY THE CONTROL MARKED PERMITH ALL AND CLEANING, CONSINUE ON THE SEPLANING SETHER AND REALES PLANT AND SEDMENTON CONTROL MEDICAL DAVE	
D 3. ACREAGE: DISTURBED AREA = APPROX. 6,000 SF 4. PROJECT IS LOCATED IN NEW HANOVER COUNTY, NORTH CAROLINA, REFERENCE DEED BOOK 4. PROJECT IS LOCATED IN NEW HANOVER COUNTY, NORTH CAROLINA, REFERENCE DEED BOOK 5. ALL CONSTRUCTION MUST CONFORM WITH APPROVED LAND DEVELOPMENT PERMITS, LOCAL S FEDERAL, LAW AND DESIGN MANUAL, LATEST EDITON. 6. NOTFY INSPECTOR 24 HOURS PROR TO CONSTRUCTION. 7. OFF-STREET PARKING SHALL BE PROVIDED AND MAINTAINED THROUGHOUT CONSTRUCTION. 8. EXISTING AND ROUCH GRADING CONTOURS ARE AT ONE (1) FOOT INTERVALS BASED ON SUB 9. RIGHT-OF-WAY ADJACENT TO THE PROJECT IS PUBLIC AND NULY WORK REQUIRED TO COME 9. RIGHT-OF-WAY ADJACENT TO THE PROJECT IS PUBLIC AND NULY WORK REQUIRED TO COME 9. RIGHT-OF-WAY ADJACENT TO THE PROJECT IS PUBLIC AND NULY WORK REQUIRED TO COME 9. RIGHT-OF-WAY ADJACENT TO THE PROJECT IS PUBLIC AND NULY WORK REQUIRED TO COME 9. RIGHT-OF-WAY ADJACENT TO THE PROJECT IS PUBLIC AND NULY WORK REQUIRED TO COME 9. RIGHT-OF-WAY ADJACENT TO THE PROJECT WINN THE RIGHT-OF-WAY. 10. ACCEPTANCE OF THESE PLANS BY THE CITY DOES NOT RELIFICATION. 9. RIGHT-OF-WAY ADJACENT THE CITY ODES NOT RELIFICATION. 9. RIGHT-OF-WAY ADJACENT THE CITY ODES NOT RELIFICATION. 9. ANDY ANY SUCH DAWNER ADDIVINGUAL DIVINGTON. 9. ANDY ANAY DEATH CONTRES AND THE CITY ODES NOT RECARMENT DOWNTHAL REPROSED 9. ANOVENT SUCH THANDAL DET CONTR	
 PROJECT IS LOCATED IN NEW HANGVER COUNTY, NORTH CAROLINA. REFERENCE DEED BOOK PAGE 1319. ALL CONSTRUCTION MUST CONFORM WITH APPROVED LAND DEVELOPMENT PERMITS, LOCAL S FEDERAL LAW AND REQUERENTS OF THE NORTH CAROLINA REGISTON AND SEDMENT CONTR PLANNING AND DESIGN MANUAL, LATEST EDITON. NOTIFY INSPECTOR 24 HOURS PROR TO CONSTRUCTION. OFF-STREET PARKING SHALL BE PROVIDED AND MAINTAINED THROUGHOUT CONSTRUCTION. DOTFY INSPECTOR 24 HOURS PROR TO CONSTRUCTION. EXISTING AND ROUCH CRADING CONTOURS ARE AT ONE (1) FOOT INTERVALS BASED ON SUB PROVIDED BY CSAEL, INC. RICHT-OF-MAY ADJACENT TO THE PROJECT IS PLEILIC AND ONLY WORK REQUIRED TO COMP PROPOSED IMPROVEMENTS IS AUTHORIZED WITHIN THE RIGHT-OF-MAY. ACCEPTANCE OF THESE PLANS BY THE CITY DOES NOT RELICE VERTICE HOURED TO COMP PROPOSED IMPROVEMENTS IS AUTHORIZED WITHIN THE RIGHT-OF-WAY. ACCEPTANCE OF THESE PLANS BY THE CITY DEF NOT ALLENCY PERMIT HOLDER FROM MET REQUIREMENTS OF THE CITY OF WILLINGTON'S OFFICIAL COOL, SEDMENTATION & REROSINO ORDINANCE, THE RUES AND REQLISIONS OF THE NEW HANGVER COUNTY HEALTH DEPART US ARMY CORPS OF ENGINEERS AND ANY OTHER LOCAL, STATE, OR FEDERAL LAW OR REQUIRED THEY RELATE TO DEVELOPMENT IN THE CITY OF MULMISTON, INC. OWNER AGREES EN IMPLEMENTATION OF THESE PLANS BY THE CAND. WAY RELEVES OWNER OF RESPONSEULTY NOT TO AUXERSELY IMPACT DOWNSTRIAL RACOPTICE PLANS BY THE VIEW PLANS AND THE ISSUER AND ACCEPTED PLANS BY THE C APPROVED REVISIONS. WARK ACKNIVILEDES THAT ALL CARDITIONAL PERMITTING, INC. OWNER AGREES EN INDELING AND THE SEALE ADDITIONAL PERMITTING, INC. OWNER AGREES OND BUSTIBEING ACTIVITY, ENGOS AND SECONTAL CONTROL MASHER AND STORMWATER MANAGEMENT ACTIVITY DURING OR AFTER CONSTRUCTION. WAY RELEVES ON THE CAND. AND THE SECONTED AND THE CONTROL MAY REQUIRE ADDITIONAL PERMITTING, INC. HEAD NOT, IN ANY WAY, SUGCEST THAT ALL OTHER REQUIREMENTS FOR THE LEAN ADDITIONAL PERMITTING, IN	
PAGE 1319. E 5. ALL CONSTRUCTION MUST CONFORM WITH APPROVED LAND DEVELOPMENT PERMITS, LOCAL S FEDERAL LAW AND RECURREMENTS OF THE NORTH CAROLINA ERGISION AND SEDMENT CONTR PLANNING AND DESIGN MANUAL, LATEST ED TON. 6. NOTFY INSPECTOR 24 HOURS PROR TO CONSTRUCTION. 7. OFF-STREET PARKING SHALL BE PROVIDED AND MAINTAINED THROUGHOUT CONSTRUCTION. 7. EXISTING AND ROUGH GRADING CONTOURS ARE AT ONE (1) FOOT INTERVALS BASED ON SUF PROVIDED BY GSAE, INC. 9. Right=OF=WAY ADJACENT TO THE PROJECT IS PUBLIC AND ONLY WORK REQUIRED TO COMP PROPOSED INTERVAL AND AND AND THE CITY DOES NOT RELEVE PERMIT HOLDER FROM MEET ORDINERMENTS OF THE CITY OF WILMINGTON'S OFFICIAL CODE, SEDMENTATION & ERGISION O ORDINANCE, THE RISES AND REQUIRING THE CITY OF WILMINGTON, SECONDY THEATTON & ERGISION US ARMY CORPS OF ENGINEERS AND ANY OTHER LOCAL, STATE, OR FEDERAL LAW OR REGU THEY RELATE TO DEVELOPMENT IN THE CITY OF WILMINGTON, NC. 8. 11. OWNER AGREES BY IMPLEMENTATION OF THESE PLANS THAT ALL LAND CLEARING, CONSTRUCT WAY RELEVES CONDER OF RESPONSIBILITY NOT TO ADVERSELY MEACT DOWNER TAR PROPER REGARING ANY LAND DISTURBING CATIFUTS GOIN AND SEMENT CONTICULAR PROPERT HE ACCEPTANCE OF THESE FLANS AND THE ISSUENCE OF ASSOCIATED DEVELOPMENT PERMITING NOT, IN ANY WAY, SUGGEST THAT ALL OTHER REQUIREMENTS FOR THE LEGAL OR APPROVAL PERMITING AND DISTURBING AND THE REQUIREMENTS FOR THE LEGAL OR APPROVAL OPERATIONS FOR THESE ACTIVITY WICH MAY REQUIRE ADDITIONAL PERMITTING, HAVE BEEN IN OONUS IS ON THE OWNER/DEVELOPER IN ANA PROPRIATE AND LEGAL WANNER. PLAN ACC OR PREMIT ISSUENCE OF ASSOCIATED DEVELOPMENT PERMITING NOT, IN ANY WAY, SUGGEST THAT ALL OTHER REMITS SOCIATED DEVELOPMENT PERMIT NOT, IN ANY WAY, SUGGEST THAT ALL OTHER REMITS SOCIATED DEVELOPMENT PERMIT OPERMIL ISSUBACC DOES NOT ADDERDENDER ADD LEGAL WANNER, PLAN	5326.
B FEDERAL LAW AND RECURRENTS OF THE NORTH CAROLINA ERGSION AND SEDMENT CONTR PLANNING AND DESIGN MANUAL, LATEST EDITON. C NOTFY INSPECTOR 24 HOURS PRIOR TO CONSTRUCTION. C OFF-STREET PARKING SHALL BE PROVIDED AND MAINTAINED THROUGHOUT CONSTRUCTION. E EXISTING AND ROUGH GRADING CONTOURS ARE AT ONE (1) FOOT INTERVALS BASED ON SUR PROMDED BY GS&E, INC. F INCHT-OK-WAY ADJACENT TO THE PROJECT IS PUBLIC AND ONLY WORK REQUIRED TO COME PROPOSED IMPROVEMENTS IS AUTHORIZED WITHIN THE RIGHT-OF-WAY. IO. ACCEPTANCE OF THESE PLANS BY THE CITY DOES NOT RELIEVE PERMIT HOLDER FROM MEET REQUIREMENTS OF THE CITY OF WILMINGTON'S OFFICAL CODE, SEDMENTIATION & FROGUN US ARMY CORPS OF ENCINEES AND ANY OTHER LOCAL, STAIL, OR FEDERAL LAW OR REQUIRE THEY RELATE TO DEVELOPMENT IN THE CITY OF WILMINGTON, CONTENUE APPROVED REVISION. COWER ACKNOWLEDGES THAT AUL LAND CLEARING, CONSTRUCT DEVELOPMENT AND DRAINAGEL ACTIVITY, BENSION AND SEDMENT CONTROL MEASURE AN STORMWATER MANAGEWENT ACTIVITY, BENSION AND SEDMENT CONTROL MEASURE AN STORMWATER MANAGEWENT ACTIVITY, BENSION AND SEDMENT CONTROL MEASURE AN STORMWATER MANAGEWENT ACTIVITY, URICH CARTER CONSTRUCTION. CONTROL MACKNOWLEDGES THE ACCEPTED BY LOCAL CONTROL FREE TO INSOLVE THE ACCEPTED PLANS. H INC. AND PRAVILE DOES NOT AND REDUCTIONAL PERMITTING OR APPER BEGRARONG ANY LAND DISTURBENCE OFTHE PLANS THE ISTANCE OF ASCOLATION. CONTRU ACCEPTED THE ACCEPTANCE OF THESE TANS AND ANY REQUEREMENT CONTRUCTION. CONTRU ACCEPTED THE ACCEPTED SOLATION SOLATIES AND THE DEVELOPMENT OF RATIONS FOR THIS ACTIVITY, WHICH MAY REQUEREMENT AND REPORTING OR APPER BEGRARONG ANY LAND DEVELOPMENT AND APPERDIATE AND LEGAL WARKER, PLAN ACC OR PERMINER AND AND ADDES NOT CONSTRUCTION. A	
 B. NOTHY INSPECTOR 24 HOURS PRICE TO CONSTRUCTION. OFF-STREET PARKING SHALL BE PROVIDED AND MAINTAINED THROUGHOUT CONSTRUCTION. EXISTIG AND ROUGH GRADING CONTOURS ARE AT ONE (1) FOOT INTERVALS BASED ON SUB PROVIDED BY GS&E, INC. RICHT-OF-WAY ADJACENT TO THE PROJECT IS PUBLIC AND ONLY WORK REQUIRED TO COMP PROPOSED IMPROVEMENTS IS AUTHORIZED WITHIN THE RIGHT-OF-WAY. ACCEPTANCE OF THESE PLANS BY THE CITY DOES NOT RELIEVE PERMIT HOLDER FROM MEET REQUIREMENTS FOR THE CITY OF WILMINGTON, SOFTICAL CODE, SEDIMENTATION & EROSION ON GRIDMANCE, THE RULES AND REQUIRITORS OF THE NEW HANDYER COUNTY HEALTH DEPART US ARMY CORPS OF EVIONIERS AND ANY OTHER LOCAL, STATE; OR FEDERAL LAW OR REGUINANCE, THE RULES AND REQUIRITONS OF THE NEW HANDYER COUNTY HEALTH DEPART US ARMY CORPS OF EVIONIERS AND ANY OTHER LOCAL, STATE; OR FEDERAL LAW OR REGUINANCE COMPOSIDING. OWNER ACKNOWLED EXPONDENT ON THE PLANS BY THE C WAY RELEVES OWNER OF RESPONSIBILITY NOT TO ADVERSILY IMPACT DOWNSTREAM PROPER REGARDING ANY LAND DISTURBING ACTIVITY, EROSION AND SEDMENT CONTROL MEASURE AN STOMMAYER MANAGEMENT ACTIVITY UNTON OR AFTER CONSTRUCTION. OWNER ACKNOWLED THE ACCEPTEND OF THESE OWNER ACKNOWLED THE ACCEPTEND FOR THIS SUBJACE. OF ASSOCATED DEVELOPMENT TRANS AND THE OWNER/DEVELOPMENT TRANS AND THE ACCURATE DIANO AND SEDMENT CONTROL MEASURE AND STOMMAYER MANAGEMENT ACTIVITY UNTON OR AFTER CONSTRUCTIONAL DERNITING OR APPROPRIATE MANA AND RECOURDER ADDITIONAL PERMITTING OR APPROPRIATE MANA AND RECOURDENT OF THIS PROVEMENT AND THE ACTIVITY WHICH MAY BE COURTED ADDITIONAL PERMITTING OR APPROPRIATE AND AVE RECOURDENT OFTEM THE AND AREA DARRAGON OF THE ACCEPTED PLANS. IF ACTUAL SITE CONDITIONS VARY FROM ACCEPTED PLANS. IT IS THE OWNER/DEVELOPERS RESTORDING THIS SOLATED OF EXCEPTED PLANS. IF ACTUAL SITE CONDITIONS VARY FROM ACCEPTED PLANS. IT IS THE OWNER/DEVELOPERS RESSOMENT OF CONDITIONS VARY FROM ACCEPTED PLANS. EVENTION ON THE CONTRACTOR STALL MARKER AND AWA	
 B. EXISTING AND ROUGH GRADING CONTOURS ARE AT ONE (1) FOOT INTERVALS BASED ON SUB PROVIDED BY GS&E, INC. B. RICHT-OF-WAY ADJACENT TO THE PROJECT IS PUBLIC AND ONLY WORK REQUIRED TO COMP PROPOSED IMPROVEMENTS IS AUTHORIZED WITHIN THE RIGHT-OF-WAY. C. ACCEPTANCE OF THESE PLANS BY THE CITY DOES NOT RELIEVE PERMIT HOLDER FROM MEET REQUIREMENTS OF THE CITY OF WILMINGTONS OFTICAL CODE, SEDIMENTATION & ERGISION OF ORDINANCE, THE RULES AND REGULATIONS OF THE NEW HANDVER COUNTY HEALTH DEPARTM US ARMY CORPS OF ENGINEES AND ANY TORTS OF THE CITY OF WILMINGTONS NOC. OWNER AGREES BY IMPLEMENTATION OF THESE PLANS THAT ALL AND CLEARING, CONSTRUCT DEVELOPMENT AND DRAINAGE ACTIVITS WILL BE DONE ACCOORDING TO THESE ACCEPTED PLAPPROVED REMISIONS. OWNER ACKNOMLEDGES THAT ACCEPTANCE OF THE PLANS BY THE? G. WAREY REPORTSIONS. OWNER ACKNOMLEDGES THAT ACCEPTANCE OF THE PLANS BY THE? G. WAREY RELEVES OWNER OF RESPONSIBILITY NOT TO ADVERGE OF THE PLANS BY THE? G. WAREY REPORTSIONS. OWNER ACKNOMLEDGES THAT ACCEPTINCE OF THE PLANS BY THE? G. WAREY AND ANAGEMENT ACTIVITY DURING OR AFTER COUNTRUTON. OWNER ACKNOMLED THE ACCEPTANCE OF THESE PLANS AND THE ISSUANCE OF ASSOCIATED DEVELOPMENT FOR NOT. IN ANY WAY, SUGGEST THAT ALL OTHER REQUIREMENTS FOR THE BEAL OR PROPERING PERMINS FOR THESE PLANS AND THE ISSUANCE OF ASSOCIATED DEVELOPMENT FOR NOT. IN ANY WAY, SUGGEST THAT ALL OTHER REQUIREMENTS FOR THE ACCEPTANCE OF THESE PLANS. H. M. ONUS IS ON THE CONTRUCTORE TO DISCOVER WHAT AND DISTURBING ACTIVITY WHICH MAY PROPER TO DISCOVER WHAT AND LEGAL OR APPROPRING PERMINS FOR THE STANDARDS OR OTHER PREMITS WORK MADE ADDITIONAL PERMITING, HAVE DEEN AND ASSESSMENT OF CONDINING AND THE CITY DOWNER ACKNOMLED LAWS, POLICES, STANDARDS DOES NOT ASSOLVE THE APPLICANT FROM COMPLITING WITH ALL APPLIANY AND ALL LAND DISTURBING ACTIVITY WHICH MATANA DAREA DISTURBING ACTIVITY WHICH ACCORDAND THE CONTRUCTION ASSESSMENT OF CONDINING AND THE PROPRIATE	
 PROVIDED BY GS&E, INC. RIGHT-OF-WAY ADJACENT TO THE PROJECT IS PUBLIC AND ONLY WORK REQUIRED TO COMP PROPOSED IMPROVEMENTS IS AUTHORIZED WITHIN THE RIGHT-OF-WAY. ACCEPTANCE OF THESE PLANS BY THE CITY DOES NOT RELIEVE PERMIT HOLDER FROM MEET REQUIREMENTS OF THE CITY OF WILMINGTON'S OFFICIAL COOE, SEDIMENTATION & ERSOSON C ORDINANCE, THE RULES AND REGULATIONS OF THE NEW HANOVER COUNTY HEALTH DEPARTM US ARMY CORPS OF ENGINEERS AND ANY OTHER LOCAL, STATE, OR FEDERAL LAW OR REGULATIONS OF THE INTER ACCORDING TO THESE ACCORTING THE PROFED PL APPROVED REVISIONS. OWNER ACKNOWLEDGES THAT ALL LAND CLEARING, CONSTRUCT WAY RELEVES OWNER OF RESPONSIBILITY NOT TO ADVERSELY IMPACT DOWNSTREAM PROFER RECARDING ANY LAND DISTURBING ACTIVITY, ERGISION AND SEDMENT CONTROL MEASURE AN STORMWATER MANAGEMENT ACTIVITY DURING OR AFTER CONSTRUCTON. OWNER ACKNOWLED THE ACCEPTANCE OF THIS EPLANS AND THE SUBANCE OF ASSOCIATED DEVELOPMENT THAT NOT, IN ANY WAY, SUGGEST THAT ALL OTHER REQUIREMENTS FOR THE LEGAL OR APPROFED PLANS OF THIS ACTIVITY, WHICH MAY REQUIRE ADDITIONAL PERMITTING, HAVE BEEN M ONUS IS ON THE OWNER/DEVELOPER TO DISCOVER WHAT ADDITIONAL PERMITTING, HAVE BEEN M ONUS IS ON THE OWNER/DEVELOPER TO DISCOVER WHAT ADDITIONAL PERMITTING, AVE BEEN NOT, IN ANY WAY, SUGGEST THAT ALL OTHER REQUIREMENTS FOR THE LEGAL OR APPROFED BE INCESSARY, IC AND DISTURBANCE OFER PERMITS WHICH MAY BE REQUIRED FOR THIS ACTIVITY WICH MAY REQUIRE DATA AND AND REAL AND RECENT A DOITONAL PERMITTING, HAVE BEEN OF PERMIT ISSUANCE DOES NOT ABSOLVE THE APPLICANT FROM COMPLYING WITH ALL APPL LAWS, POLICIES, STANDARDS OR OTHER PERMITS WHICH MAY BE REQUIRED FOR THE LECAL OR APPROFED BE INCESSARY, IO IN STRICT ACCORDANCE WITH ACCEPTED PLANS. IF A CTUAL SITE CONDITIONS VARY FROM ACCEPTED PLANS. IT IS THE OWNER/S RESPONSIBILITY TO INFORMENT OF CONDITION, PROJECT CONSTRUCTION MAY BE DELAYED DURING ASSESSMENT ASSESSMENT OF CONDITION, PROJECT CONSTRUCTION MAY BE DELAYED DURING ASSESSMENT ACCEPTANCE OF THESE PLANS MAY	VEY
F PROPOSED IMPROVEMENTS IS AUTHORIZED WITHIN THE RIGHT-OF-WAY. 10. ACCEPTANCE OF THESE PLANS BY THE OTY DOES NOT RELIEVE PERMIT HOLDER FROM MEET REQUIRENENTS OF THE RICEY ADD FWILMINGTON'S OFFICIAL CODE, SEDMENTATION & EROSION CO ORDINANCE, THE RULES AND REQUIATIONS OF THE NEW HAMOVER COUNTY HEALTH DEPART US ARMY CORPS OF ENGINEERS AND ANY OTHER LOCAL, STATE, OR FEDERAL LAW OR REGUITES VIEW DE DOME ACCORDING TO THESE ACCEPTED PLUS ARMY CORPS OF ENGINEERS AND ANY OTHER LOCAL, STATE, OR FEDERAL LAW OR REGUITES VIEW DE DOME ACCORDING TO THESE ACCEPTED PLUS APPROVED REVISIONS. OWNER ACKNOWLED STATA ACCEPTANCE OF THE PLANS BY THE C WAY RELIEVES OWNER OF RESPONSIBILITY NOT TO ADVERSELY IMPACT DOWNSTREAM PROPER REGARDING ANY LAND DISTURBING ACTIVITY. EROSION AND SEDMENT CONTROL MEASURE AN STORMWATER MANAGEMENT ACTIVITY, WICH MAY RECONSTRUCTION, OWNER ACKNOWLED THE ACCEPTANCE OF THESE PLANS AND THE ISSUANCE OF ASSOCIATED DEVELOPMENT FERMING () A THE RECONSTRUCTION, OWNER ACKNOWLED THE ACCEPTANCE OF THESE PLANS AND THE ISSUANCE OF ASSOCIATED DEVELOPMENT FERMING () A THE CONSTRUCTION. OWNER ACKNOWLED THE ACCEPTANCE OF THESE PLANS AND THE SSUANCE OF ASSOCIATED DEVELOPMENT FERMING () A THE CONSTRUCTION. SOURCE AVAILABLY SOURCE OF ASSOCIATED DEVELOPMENT FERMING () ANY SUGGEST THAT ALL OTHER REQUIREMENTS FOR THE LEGAL OR APPROPRING DESIDENT TO DISCOVER WHAT ADDITIONAL PERMITTING OR APPROPRING DE WITT ISSUANCE DEDES NOT ABSOLVE THE APPLICANT FROM COMPLYING WITH ALL APPLICAWS, POUCIES, STANDARDS OR O THER PERMITS MAY BE REVOKED AT ANY TIME IF THE CONSTRUCTION ON PERMITINO, IN ANY WAY, SUGGEST OR OTHER PERMITS MORE DECENTED PLANS. 12. ANY AND ALL LAND DISTURBANCE PERMITS MAY BE REVOKED AT ANY TIME IF THE CONSTRUCTION ASSESSMENT OF CONDITIONS, PROVED CONSTRUCTION MAY BE DELAYED DURING ASSESSMENT OF CONDITIONS, NOR MEES PLANS MAY AND RECORDARD AND THE ACCEPTED PLANS.	
Image: Construction of the city of willing ton's official cools. Sedimentation & Erosion of Ordinance, the Rules and Regulations of the New Hanover county Health Departing us ARMY corps of ensineers and any office local, state, or rederal Law or regulated to the redevelopment in the city of willing ton, no. Image: Corps of ensineers and only office sedimentation of these plans that all LAND Clearing, construct on where address will be pone according to these accepted plans. Any relieves owner acknowledges that acceptance of the plans by the corps and response of the corps and response and response of the corps and response of t	LEIE
G DEVELOPMENT AND DRAINAGE ACTIVITIES WILL BE DONE ACCORDING TO THESE ACCEPTED PL APPROVED REVISIONS. OWNER ACKNOWLEDGES THAT ACCEPTANCE OF THE PLANS BY THE C WAY RELEVES OWNER OF RESPONSIBILITY NOT TO ADVERSELY IMPACT DOWNSTREAM PROPER REGARDING ANY LAND DISTURBING ACTIVITY, EROSION AND SEDIMENT CONTROL MEASURE AN STORMWATER MANAGEMENT ACTIVITY DURING OR AFTER CONSTRUCTION. OWNER ACKNOWLE THE ACCEPTANCE OF THESE PLANS AND THE ISSUANCE OF ASSOCIATED DEVELOPMENT PERM NOT, IN ANY WAY, SUGGEST THAT ALL OTHER REQUIREMENTS FOR THE LEGAL OR APPROPRI OPERATIONS FOR THIS ACTIVITY, WINCH MAY REQUIRE ADDITIONAL PERMITTING, HAVE BEEN M ONUS IS ON THE OWNER/DEVELOPER TO DISCOVER WHAT ADDITIONAL PERMITTING OR APPROP BE NECESSARY, IF ANY, TO OPERATE IN AN APPROPRIATE AND LEGAL MANNER. PLAN ACC OR PERMIT ISSUANCE DOES NOT ABSOLVE THE APPLICANT FROM COMPLYING WITH ALL APPL LAWS, POLICIES, STANDARDS OR OTHER PERMITS WHICH MAY BE REQUIRED FOR THIS PROJECT IS NOT IN STRICT ACCORDANCE WITH ACCEPTED PLANS. 12. ANY AND ALL LAND DISTURBANCE PERMITS MAY BE REVOKED AT ANY TIME IF THE CONSTRU- PROJECT IS NOT IN STRICT ACCORDANCE WITH ACCEPTED PLANS. 13. IF ACTUAL SITE CONDITIONS VARY FROM ACCEPTED PLANS. 14. ACCEPTANCE OF THESE PLANS DOES NOT CONSTITUTE APPROVAL BY THE CITY OF WILMINGT LAND DISTURBING ACTIVITY WITHIN WETLAND AREAS. IT IS THE OWNER'S RESPONSIBILITY TO THE APPROPRIATE REGULATORY AGENCY FOR APPROVAL OF ANY WETLAND AREA DISTURBAN 15. 15. EXISTING UTILITIES SHOWN ON PLAN ARE APPROXIMATE. CONTRACTOR IS TO VERIFY LOCATI WORK IS SUBJECT TO THE LOCATION AND PRESENCE OF EXISTING UTILITIES AND INFORMATIO SHOWN ON THESE PLANS MAY NOT BE COMPLETE. 16. THE SUBJECT SITE IS SHOWN ON PLAN ARE APPROXIMATE. CONTRACTOR IS TO THER PANEL# 3129J, MAP# 37203	ONTROL IENT, THE
Image: Interpretation of the interp	ANS OR ITY IN NC TY D/OR
H ONUS IS ON THE OWNER/DEVELOPER TO DISCOVER WHAT ADDITIONAL PERMITTING OR APPROBE NECESSARY, IF ANY, TO OPERATE IN AN APPROPRIATE AND LEGAL MANNER. PLAN ACC OR PERMIT ISSUANCE DOES NOT ABSOLVE THE APPLICANT FROM COMPLYING WITH ALL APPL LAWS, POLICIES, STANDARDS OR OTHER PERMITS WHICH MAY BE REQUIRED FOR THIS PROJECT 12. ANY AND ALL LAND DISTURBANCE PERMITS MAY BE REVOKED AT ANY TIME IF THE CONSTRUPROJECT IS NOT IN STRICT ACCORDANCE WITH ACCEPTED PLANS. 13. IF ACTUAL SITE CONDITIONS VARY FROM ACCEPTED PLANS, IT IS THE OWNER/DEVELOPERS RESPONSIBILITY TO INFORM THE ENGINEER OF RECORD AND THE CITY ZONING ADMINISTRATOI ASSESSMENT OF CONDITION. PROJECT CONSTRUCTION MAY BE DELAYED DURING ASSESSMENT 14. ACCEPTANCE OF THESE PLANS DOES NOT CONSTITUTE APPROVAL BY THE CITY OF WILMINGT LAND DISTURBING ACTIVITY WITHIN WETLAND AREAS. IT IS THE OWNER'S RESPONSIBILITY TO THE APPROPRIATE REGULATORY AGENCY FOR APPROVAL OF ANY WETLAND AREA DISTURBAN 15. EXISTING UTILITIES SHOWN ON PLAN ARE APPROXIMATE. CONTRACTOR IS TO VERIFY LOCATI & PRESENCE OF ALL UTILITIES AND REPORT ANY DISCREPANCIES TO THE ENGINEER. ALL WORK IS SUBJECT TO THE LOCATION AND PRESENCE OF EXISTING UTILITIES AND INFORMATIO SHOWN ON THESE PLANS MAY NOT BE COMPLETE. 16. THE SUBJECT SITE IS SHOWN TO BE OUTSIDE THE 0.2% ANNUAL CHANCE FLOODPLAIN PER F PANEL# 3129J, MAP# 3720312900J (MAP REVISED: APRIL 3, 2006). 17. WHERE A NOTE IS SHOWN ON ANY INDIVIDUAL PLAN SHEET, THAT NOTE PERTAINS TO THE F ON WHOLE. 18. IF A CONTRACTORY ITEM IS FOUND WITHIN THE PLAN SET, OR WHERE PLANS CONTRADICT AUTHORITIES, THE CONTRACTOR SHALL IMMEDIATELY NOTIFY THE ENGINEER AND AWAIT DIREC <th>IITS DOES ATE</th>	IITS DOES ATE
H OR PERMIT ISSUANCE DOES NOT ABSOLVE THE APPLICANT FROM COMPLYING WITH ALL APPL LAWS, POLICIES, STANDARDS OR OTHER PERMITS WHICH MAY BE REQUIRED FOR THIS PROJECT 12. ANY AND ALL LAND DISTURBANCE PERMITS MAY BE REVOKED AT ANY TIME IF THE CONSTRUPROJECT IS NOT IN STRICT ACCORDANCE WITH ACCEPTED PLANS. 13. IF ACTUAL SITE CONDITIONS VARY FROM ACCEPTED PLANS, IT IS THE OWNER/DEVELOPERS RESPONSIBILITY TO INFORM THE ENGINEER OF RECORD AND THE CITY ZONING ADMINISTRATOI ASSESSMENT OF CONDITION. PROJECT CONSTRUCTION MAY BE DELAYED DURING ASSESSMENT OF CONDITION. PROJECT CONSTRUCTION MAY BE DELAYED DURING ASSESSMENT OF CONDITION. PROJECT CONSTRUCTION MAY BE DELAYED DURING ASSESSMENT 14. ACCEPTANCE OF THESE PLANS DOES NOT CONSTITUTE APPROVAL BY THE CITY OF WILMINGT LAND DISTURBING ACTIVITY WITHIN WETLAND AREAS. IT IS THE OWNER'S RESPONSIBILITY TO THE APPROPRIATE REGULATORY AGENCY FOR APPROVAL OF ANY WETLAND AREA DISTURBAN 15. EXISTING UTILITIES SHOWN ON PLAN ARE APPROXIMATE. CONTRACTOR IS TO VERIFY LOCATI & PRESENCE OF ALL UTILITIES AND REPORT ANY DISCREPANCIES TO THE ENGINEER. ALL WORK IS SUBJECT TO THE LOCATION AND PRESENCE OF EXISTING UTILITIES AND INFORMATIO SHOWN ON THESE PLANS MAY NOT BE COMPLETE. 16. THE SUBJECT SITE IS SHOWN TO BE OUTSIDE THE 0.2% ANNUAL CHANCE FLOODPLAIN PER F PANEL# 3129J, MAP# 3720312900J (MAP REVISED: APRIL 3, 2006). 17. WHERE A NOTE IS SHOWN ON ANY INDIVIDUAL PLAN SHEET, THAT NOTE PERTAINS TO THE F ON WHOLE. 18. IF A CONTRADICTORY ITEM IS FOUND WITHIN THE PLAN SET, OR WHERE PLANS CONTRADICT AUTHORITIES, THE CONTRACTOR SHALL IMMEDIATELY NOTIFY THE ENGINEER AND AWAIT DIRECT	VALS MAY
 PROJECT IS NOT IN STRICT ACCORDANCE WITH ACCEPTED PLANS. 13. IF ACTUAL SITE CONDITIONS VARY FROM ACCEPTED PLANS, IT IS THE OWNER/DEVELOPERS RESPONSIBILITY TO INFORM THE ENGINEER OF RECORD AND THE CITY ZONING ADMINISTRATOI ASSESSMENT OF CONDITION. PROJECT CONSTRUCTION MAY BE DELAYED DURING ASSESSMEN 14. ACCEPTANCE OF THESE PLANS DOES NOT CONSTITUTE APPROVAL BY THE CITY OF WILMINGT LAND DISTURBING ACTIVITY WITHIN WETLAND AREAS. IT IS THE OWNER'S RESPONSIBILITY TO THE APPROPRIATE REGULATORY AGENCY FOR APPROVAL OF ANY WETLAND AREA DISTURBAN 15. EXISTING UTILITIES SHOWN ON PLAN ARE APPROXIMATE. CONTRACTOR IS TO VERIFY LOCATI & PRESENCE OF ALL UTILITIES AND REPORT ANY DISCREPANCIES TO THE ENGINEER. ALL I WORK IS SUBJECT TO THE LOCATION AND PRESENCE OF EXISTING UTILITIES AND INFORMATIO SHOWN ON THESE PLANS MAY NOT BE COMPLETE. 16. THE SUBJECT SITE IS SHOWN TO BE OUTSIDE THE 0.2% ANNUAL CHANCE FLOODPLAIN PER F PANEL# 3129J, MAP# 3720312900J (MAP REVISED: APRIL 3, 2006). 17. WHERE A NOTE IS SHOWN ON ANY INDIVIDUAL PLAN SHEET, THAT NOTE PERTAINS TO THE F ON WHOLE. 18. IF A CONTRADICTORY ITEM IS FOUND WITHIN THE PLAN SET, OR WHERE PLANS CONTRADICT AUTHORITIES, THE CONTRACTOR SHALL IMMEDIATELY NOTIFY THE ENGINEER AND AWAIT DIRECT 	CABLE
 I RESPONSIBILITY TO INFORM THE ENGINEER OF RECORD AND THE CITY ZONING ADMINISTRATOL ASSESSMENT OF CONDITION. PROJECT CONSTRUCTION MAY BE DELAYED DURING ASSESSMENT I ACCEPTANCE OF THESE PLANS DOES NOT CONSTITUTE APPROVAL BY THE CITY OF WILMINGT LAND DISTURBING ACTIVITY WITHIN WETLAND AREAS. IT IS THE OWNER'S RESPONSIBILITY TO THE APPROPRIATE REGULATORY AGENCY FOR APPROVAL OF ANY WETLAND AREA DISTURBAN EXISTING UTILITIES SHOWN ON PLAN ARE APPROXIMATE. CONTRACTOR IS TO VERIFY LOCATI & PRESENCE OF ALL UTILITIES AND REPORT ANY DISCREPANCIES TO THE ENGINEER. ALL I WORK IS SUBJECT TO THE LOCATION AND PRESENCE OF EXISTING UTILITIES AND INFORMATIO SHOWN ON THESE PLANS MAY NOT BE COMPLETE. THE SUBJECT SITE IS SHOWN TO BE OUTSIDE THE 0.2% ANNUAL CHANCE FLOODPLAIN PER F PANEL# 3129J, MAP# 3720312900J (MAP REVISED: APRIL 3, 2006). WHERE A NOTE IS SHOWN ON ANY INDIVIDUAL PLAN SHEET, THAT NOTE PERTAINS TO THE F ON WHOLE. IF A CONTRADICTORY ITEM IS FOUND WITHIN THE PLAN SET, OR WHERE PLANS CONTRADICT AUTHORITIES, THE CONTRACTOR SHALL IMMEDIATELY NOTIFY THE ENGINEER AND AWAIT DIRECT. 	CTION OF
 LAND DISTURBING ACTIVITY WITHIN WETLAND AREAS. IT IS THE OWNER'S RESPONSIBILITY TO THE APPROPRIATE REGULATORY AGENCY FOR APPROVAL OF ANY WETLAND AREA DISTURBAN 15. EXISTING UTILITIES SHOWN ON PLAN ARE APPROXIMATE. CONTRACTOR IS TO VERIFY LOCATI & PRESENCE OF ALL UTILITIES AND REPORT ANY DISCREPANCIES TO THE ENGINEER. ALL I WORK IS SUBJECT TO THE LOCATION AND PRESENCE OF EXISTING UTILITIES AND INFORMATIO SHOWN ON THESE PLANS MAY NOT BE COMPLETE. 16. THE SUBJECT SITE IS SHOWN TO BE OUTSIDE THE 0.2% ANNUAL CHANCE FLOODPLAIN PER F PANEL# 3129J, MAP# 3720312900J (MAP REVISED: APRIL 3, 2006). 17. WHERE A NOTE IS SHOWN ON ANY INDIVIDUAL PLAN SHEET, THAT NOTE PERTAINS TO THE F ON WHOLE. 18. IF A CONTRADICTORY ITEM IS FOUND WITHIN THE PLAN SET, OR WHERE PLANS CONTRADICT AUTHORITIES, THE CONTRACTOR SHALL IMMEDIATELY NOTIFY THE ENGINEER AND AWAIT DIRECT. 	
 J J If a CONTRADICTORY ITEM IS FOUND WITHIN THE PLAN SET, OR WHERE PLANS CONTRADICT AUTHORITIES, THE CONTRACTOR SHOULD AWAIT DIRECT SHOULD AWAIT DIRECT SHOULD AWAIT DIRECT SHOWN ON AWAIT DIRECT OF AUTHORITIES AND INFORMATION OF A CONTRADICT AUTHORITIES, THE CONTRACTOR SHALL IMMEDIATELY NOTIFY THE ENGINEER AND AWAIT DIRECT 	CONTACT
 PANEL# 3129J, MAP# 3720312900J (MAP REVISED: APRIL 3, 2006). 17. WHERE A NOTE IS SHOWN ON ANY INDIVIDUAL PLAN SHEET, THAT NOTE PERTAINS TO THE FON WHOLE. 18. IF A CONTRADICTORY ITEM IS FOUND WITHIN THE PLAN SET, OR WHERE PLANS CONTRADICT AUTHORITIES, THE CONTRACTOR SHALL IMMEDIATELY NOTIFY THE ENGINEER AND AWAIT DIRECT. 	PROPOSED
 17. WHERE A NOTE IS SHOWN ON ANY INDIVIDUAL PLAN SHEET, THAT NOTE PERTAINS TO THE FON WHOLE. 18. IF A CONTRADICTORY ITEM IS FOUND WITHIN THE PLAN SET, OR WHERE PLANS CONTRADICT AUTHORITIES, THE CONTRACTOR SHALL IMMEDIATELY NOTIFY THE ENGINEER AND AWAIT DIRECT. 	IRM
18. IF A CONTRADICTORY ITEM IS FOUND WITHIN THE PLAN SET, OR WHERE PLANS CONTRADICT AUTHORITIES, THE CONTRACTOR SHALL IMMEDIATELY NOTIFY THE ENGINEER AND AWAIT DIREC	LAN SET
THE SOLE RISK OF THE CONTRACTOR.	TION
K 19. CONTRACTOR SHALL HAVE ALL ONSITE UTILITIES LOCATED PRIOR TO COMMENCEMENT OF WOR FAILURE TO DO SO SHALL BE AT THE SOLE RISK OF CONTRACTOR.	<Κ.
20. WRITTEN QUANTITIES ARE NOT GUARANTEED.	

0		9	10	11	12	13	14	15		
		LEGEND			SITE	E CON	DITION	S	WALTER	SECTO OMATICS
		EXISTING	PROPOSED		EXISTING CONDIT	TIONS			DOST OFFI	CE BOX 16110
	ASPHALT	N/A			ZEME, LLC CURRENTLY OPERA DARLINGTON AVENUE. THE FA				WILMINGT	ON, NC 28409 42 - 3860
	BENCHMARK	BM	N/A		PARKING AND AN IMPROVED, GENERALLY SHEET FLOWS TO	CONCRETE DRIVE TO NEIGHBORING PROPI) DARLINGTON AVEN ERTIES AND TO THE	IUE. DRAINAGE		L FIRM# C-3796
	BUILDING RESTRICTION LINE	———— BRL ———	N/A		SITE HAS SOME MATURE TREE	ES AND SOME SCRUI	3BY UNDERBRUSH.		÷ ÷	NGTON AVE
	BUILDING									INGTON
	CONCRETE									CAROLINA
	CONTOUR, INTERMEDIATE	1001	1001		PROPOSED CONE	DITIONS			PREPARED FOI	R: E, LLC
	CONTOUR, MAIN	1000	1001		THE PURPOSE OF THIS PROJE ADDITION TO THE REAR OF TH	HE EXISTING STRUCT	URE. THIS BUILDING	WILL BE	44 DARLI	NGTON AV GTON, NC
	DEMOLITION: SITE	N/A			STANDALONE, PRE-FABRICATE ASSOCIATED CONCRETE APPR AREAS AND NO PLUMBING. DF	OACH. THE NEW BUI	LDING WILL HAVE N	O OFFICE		3403
	DRAINAGE SWALE				THE EXISTING DRAINAGE PATT REQUIREMENTS.				REVISIONSNO.DATEOTSI	DESCRIPTION
	STORM DRAINAGE									
	EARTH				DETAIL					
	OVERHEAD ELECTRICAL		N/A							
	FENCE	X	X				DETAIL NUMBER			
	FIRE HYDRANT					DETAIL TI	TLE			
	FIRE WATER MAIN	∽ _Y ∿	FW		C-8	SCALE: X" = 1				
	HEADWALL					∽ SHEET NUMB	EK			
	MANHOLE/JUNCTION BOX									
	MANHOLE/JUNCTION BOX MONUMENT FOUND	MNF	N/A						-	
	NAIL SET	o ^{NS}	N/A			BREVIA			_	
	POWER POLE	\varnothing	-¢-		AGGR AGGREGATE ASPH ASPHALT B & S BELL & SPIGOT	IN IPF IPS	INCHES IRON PIN FOUN IRON PIN SET	۱D		
	RIGHT OF WAY			-	BE BUILDING LINE BLDG BUILDING	IRRIG JB	IRRIGATION JUNCTION BOX			
	SILT FENCE SPOT ELEVATION	N∕A ∘100.29	OO		CB CATCH BASIN € CENTERLINE CF CUBIC FEET	LF LP MIN	LINEAR FEET LIGHT POLE MINIMUM_			
	STORM SEWER				CO CLEAN OUT CONC CONCRETE CMP CORRUGATED ME		MANHOLE NOT APPLICAE NOT IN CONTR			
	TELEPHONE	T	———— T ———	_	CMP CORRUGATED ME ⁻ DIA DIAMETER DI DROP INLET	NTS OC	NOT TO SCALE ON CENTER			© 2016 GS&E, L
	SLOPE ARROW	N/A	- () -		DIP DUCTILE IRON PII DRVWY DRIVEWAY	PE O.D. O.F. PKING	OUTSIDE DIAMI OVER FLOW G PARKING	LILK	original drawing; t	ereon, are valid on t he dimensions of whi hes. These scales, not
	LIMITS OF CONSTRUCTION	N/A	.		E ELECTRICAL EMER EMERGENCY EOP EDGE OF PAVEME	PIV PVC R	POST INDICAT POLY VINYL C		hereon, are hereby the overall sheet dis	changed by the ratio mensions of the print ensions of the origin
	CUT OF CITY STREETS, A \$325 PERMIT SHALL BE REQUIRED FROM THE CITY PRIOR TO Date OCCUPANCY AND/ OR PROJECT ACCEPTANCE. PL. TR	CITY OF NORTH CAROL NORTH CAROL NORTH CAROL NORTH CAROL NORTH CAROL NORTH CAROL NORTH CAROL NORTH CAROL NORTH CAROL PREVIOUS CONSTRUCTION NAME ANNING AFFIC RE PRELIMINARY PLAN ISSUED FOR AGENCY RE	Division N <i>PLAN</i> DATE		ELEV ELEVATION EQUIP EQUIPMENT EXIST EXISTING FF FINISH FLOOR FIN FINISHED FH FIRE HYDRANT FT FEET FW FIRE WATER G NATURAL GAS GI GRATE INLET G.C. GROUND COVER GV GATE VALVE GM GAS METER HW HEADWALL ID INSIDE DIAMETER IE INVERT ELEVATIO	RCP R/W REQI S/W SSMH T TE TW TYP UND UND UNO VC W	RIGHT OF WA` D REQUIRED SIDEWALK	VER MANHOLE IN ELEVATION D OTHERWISE	drawing. This drawing is the source of the source of the second site of the second of	property of GEOMATIC NGINEERING, INC. as uced or copied in who nly to be used for the tifically identified here on any other project. upon request.
									PROJECT NUMBER 20-29	2 OF 8

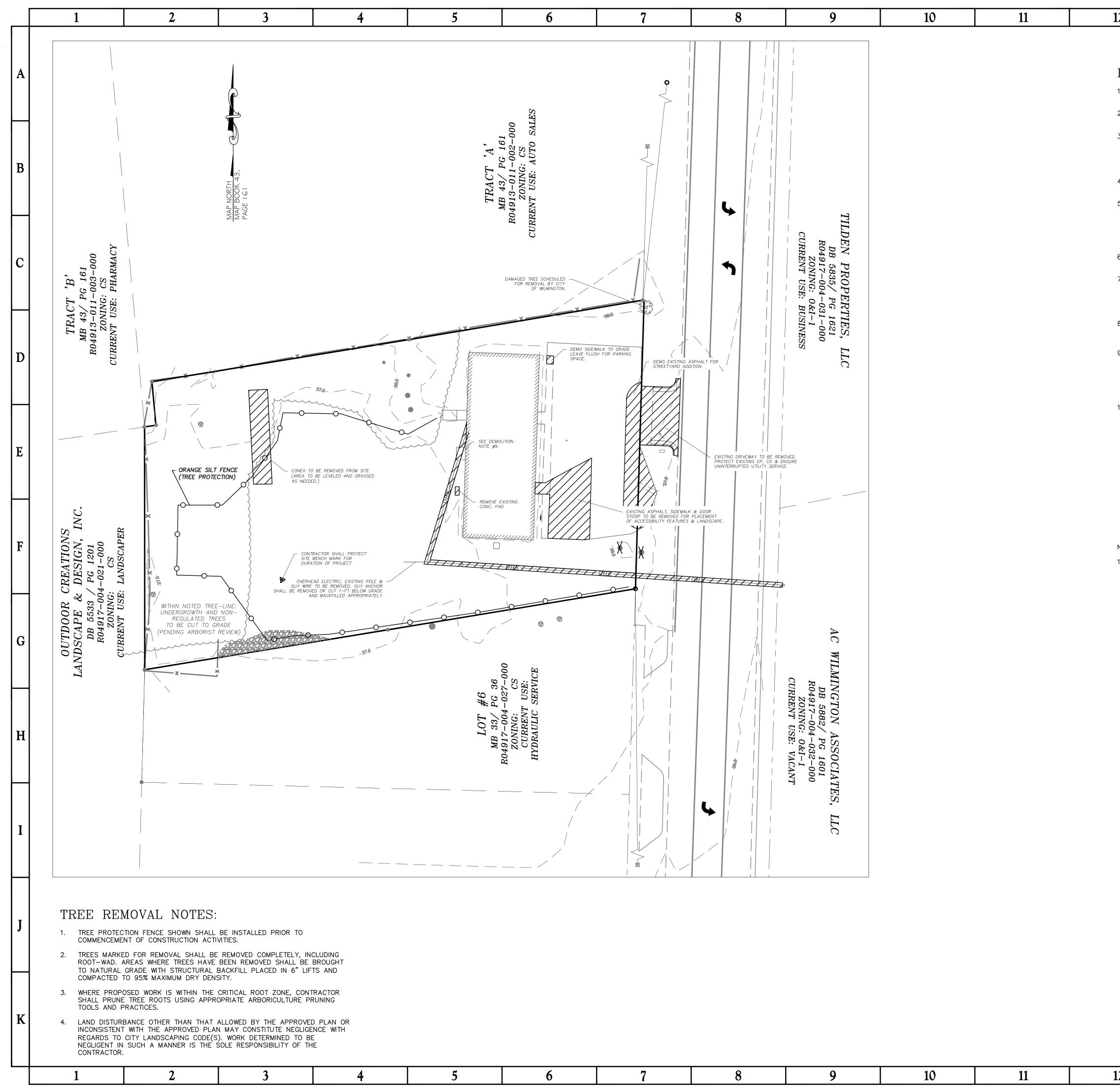


	S&E
WHITT	DMATICS NG & ENGINEERING INC.
WILMINGTO 910 · 74	E BOX 16110 N, NC 28409 2 · 3860 . FIRM# C·3796
	GTON AVE ADDITION
	NGTON CAROLINA
	, LLC
WILMING	GTON AVE TON, NC 103
REVISIONS NO. DATE OTS DE	SCRIPTION
original drawing; the are 24 by 36 inches hereon, are hereby ch	© 2016 GS&E, Inc. con, are valid on the dimensions of which the these scales, noted anged by the ratio of ensions of the print to
corresponding dimen drawing. This drawing is the pro- SURVEYING & ENG is not to be reproduc or in part. It is onl project and site specifi	perty of GEOMATICS, INEERING, INC. and ed or copied in whole y to be used for the ically identified herein on any other project. It
ABBREV	END, IATIONS, AL NOTES
DRAWN BY FCL	CHECKED BY FCL
DRAWING DATE	DRAWING NUMBER
XX/XX/XX	$C_{-}001$



6	7	8	9	10	11	12

12	13	14	15	
ND AND ABB MENT FOUND (CC MENT FOUND (IR	DNC OR STONE)			GEOMATICS
MENT SET (1/2" TCT BOUNDARY- SURVEYED		o		SURVEYING & ENGINEERING INC.
RIGHT OF WAY ERTY LINE NOT S MENT (AS NOTED,				POST OFFICE BOX 16110 WILMINGTON, NC 28409 910 - 742 - 3860
OF STRUCTURE OF PAVEMENT NG DITCH LINE			<u>/</u>	PROFESSIONAL FIRM# C-3796 44 DARLINGTON AVE
OVERHEAD ELEC NG TOPOGRAPHY MAP BOOK DEED BOOK	TRIC AND POWER POLE	OHE 		STORAGE ADDITION
PAGE NOT TO SCALE - CONCRETE - SANITARY SEW	'ER MANHOLE			WILMINGTON NORTH CAROLINA
CLEAN OUT WATER METER WATER VALVE FIRE HYDRANT BACKFLOW PREV IRRIGATION VALV CABLE TELEVISIO TELEPHONE PEDE S- ELECTRICAL T JNDERGROUND C.	E DN ESTAL RANSFORMER ABLE			PREPARED FOR: ZEME, LLC 44 DARLINGTON AVE WILMINGTON, NC 28403
GUY WIRE & AN IMPROVED PARK SQUARE FEET - EASEMENT				REVISIONS NO. DATE OTS DESCRIPTION
EDGE OF PAVEME BACK OF CURB	NT			
				© 2016 GS&E, Inc. Scales, as stated hereon, are valid on the
				original drawing; the dimensions of which are 24 by 36 inches. These scales, noted hereon, are hereby changed by the ratio of the overall sheet dimensions of the print to corresponding dimensions of the original drawing.
	[This drawing is the property of GEOMATICS, SURVEYING & ENGINEERING, INC. and is not to be reproduced or copied in whole or in part. It is only to be used for the
0	FOR EACH OPEN UTILITY CUT OF CITY STREETS, A	Public Services • Er APPROVED DRAI		project and site specifically identified herein and is not to be used on any other project. It is to be returned upon request.
	OCCUPANCY AND/ OR	Date: Permit #		DRAWING TITLE EXISTING CONDITIONS
	PROJECT ACCEPTANCE.	Signed: <u>APPROVED_CONST</u> NAME	RUCTION PLAN	DRAWN BY CHECKED BY
		PLANNING TRAFFIC FIRE		FCL FCL
			0' 40'	DRAWING DATE XX/XX/XX PROJECT NUMBER C-101
		SCALE: 1" =	20'	PROJECT NUMBER 20-29 3 OF 8
12	13	14	15	NOT ISSUED FOR CONSTRUCTION



6	7	8	9	10	11	12

12 13 14 15		12	13	14	15
-------------	--	----	----	----	----

DEMOLITION NOTES:

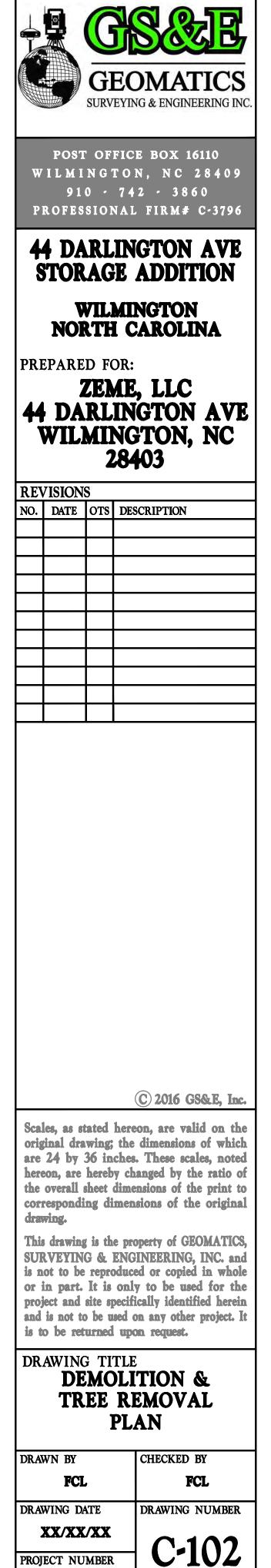
- 1. ALL DEMOLITION CUTS SHALL BE CLEAN SAW CUTS TO A DEPTH SUFFICIENT TO PROHIBIT DAMAGE TO REMAINING SURFACES AND MATERIALS.
- 2. CONTRACTOR TO COORDINATE ANY CHANGES IN FIELD CONDITIONS THAT MAY REVISE THE DESIGN WITH ENGINEER PRIOR TO PROCEEDING.
- 3. CONTRACTOR IS RESPONSIBLE FOR REPLACING AND/OR REPAIRING ANY DAMAGE TO EXISTING SITE FEATURES, INCLUDING BUT NOT LIMITED TO: EXISTING LANDSCAPE, IRRIGATION, UTILITIES AND/OR HARDSCAPE BEYOND THAT SHOWN ON THE DEMOLITION PLAN, AND AS REQUIRED TO COMPLETE THE WORK WITHIN THIS CONTRACT.
- 4. CONTRACTOR SHALL PLACE ALL NEW WORK IN ACCORDANCE WITH PLAN AND LOCAL, STATE & FEDERAL CODE.
- 5. POSITIVE DRAINAGE SHALL BE MAINTAINED BY CONTRACTOR AT ALL TIMES DURING CONSTRUCTION. AT PROJECT CLOSEOUT, POSITIVE DRAINAGE MUST BE PROVIDED FROM ALL SURFACES. FLOW TO ADJACENT LOTS (ESPECIALLY CONCENTRATED FLOW), OTHER THAN SHOWN OR EXISTING PRIOR TO CONSTRUCTION, IS NOT ACCEPTABLE AND CORRECTION SHALL BE THE SOLE RESPONSIBILITY OF THE CONTRACTOR.
- 6. CONTRACTOR IS SOLELY RESPONSIBLE FOR REMOVAL OF DEMOLISHED MATERIAL, CONSTRUCTION DEBRIS AND WASTE MATERIAL.
- WHERE DEMOLITION IS INDICATED OUTSIDE OF SUBJECT TRACT, CONTRACTOR 7. SHALL COORDINATE WITH OWNER ON EXTENT AND NATURE OF ACTIVITY. GS&E, INC. IS ONLY SHOWING DEMOLITION IN THESE AREAS FOR PURPOSES OF ILLUSTRATING A COMPREHENSIVE DEMOLITION ACTIVITY AND CONTRACTOR SHALL HAVE SOLE RESPONSIBILITY FOR THIS WORK.
- 8. EXISTING PARKING LINES ARE FADED. WHERE NECESSARY TO PROVIDE CLEAR DRIVER GUIDANCE IN NEWLY CONFIGURED PARKING AREA, CONTRACTOR SHALL ERADICATE EXISTING LINES.
- CONTRACTOR SHALL EVALUATE EXISTING CONCRETE STOOP. IF ACCEPTABLE 9. FOR INCLUSION IN NEW CONCRETE SLAB, CONTRACTOR SHALL CLEAN AND PREPARE FOR PROPER BOND AND INCLUSION WITH NEW SLAB. IF DEEMED UNACCEPTABLE FOR INCLUSION, CONTRACTOR SHALL SAW CUT CLEAN AND REMOVE FOR PLACEMENT OF NEW SLAB (SEE STRUCTURAL DRAWINGS FOR SLAB DETAILS).
- 10. CONTRACTOR SHALL REMOVE SILT FENCE/ TREE PROTECTION UPON SITE STABILIZATION AND ISSUANCE OF CERTIFICATE OF OCCUPANCY.

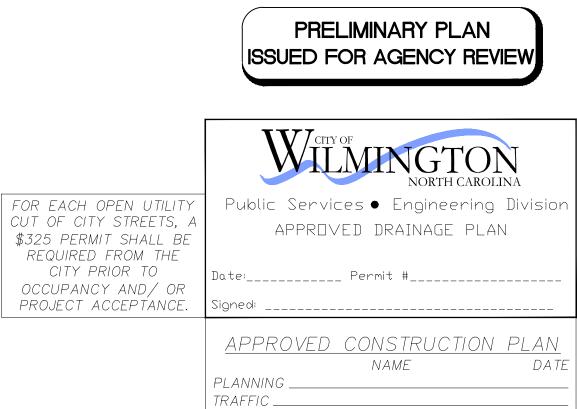
TREES TO BE REMOVED:

SYMBOL	COMMON NAME	SIZE	QUANTITY
×	PINE	24"	1

NOTES:

1. ONLY ONSITE, HEALTHY TREES REQUIRED TO BE REMOVED FOR ESSENTIAL SITE IMPROVEMENTS ARE NOTED IN THE TABLE. OFFSITE, DAMAGED, BELOW MINIMUM SIZE OR UNHEALTHY TREES DO NOT MEET CRITERIA AND ARE NOT NOTED IN THE TABLE.





SCALE: 1'' = 20'

14

20'

40

15

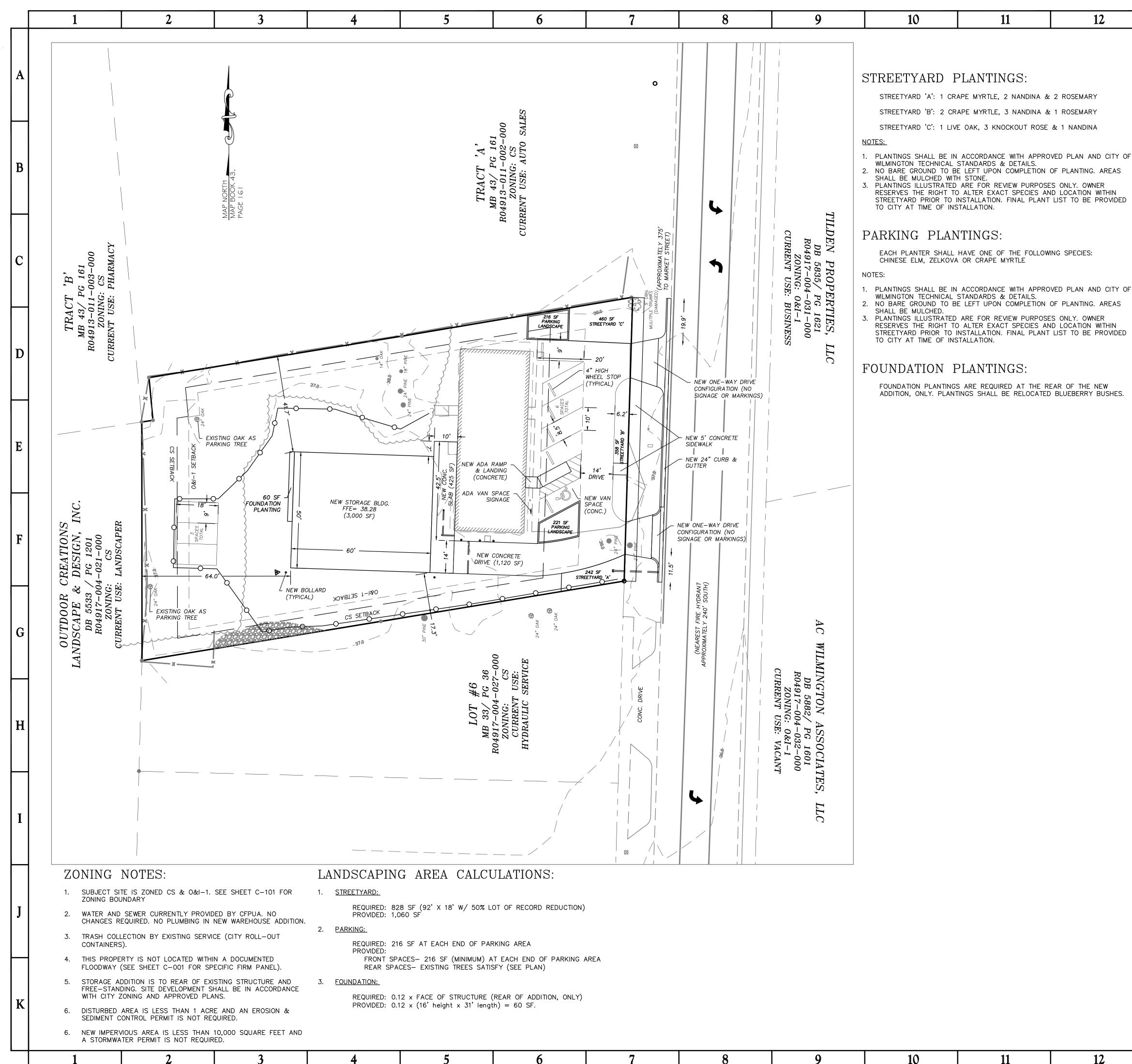
20-29

4 OF **8**

NOT ISSUED FOR CONSTRUCTION

FIRE

13

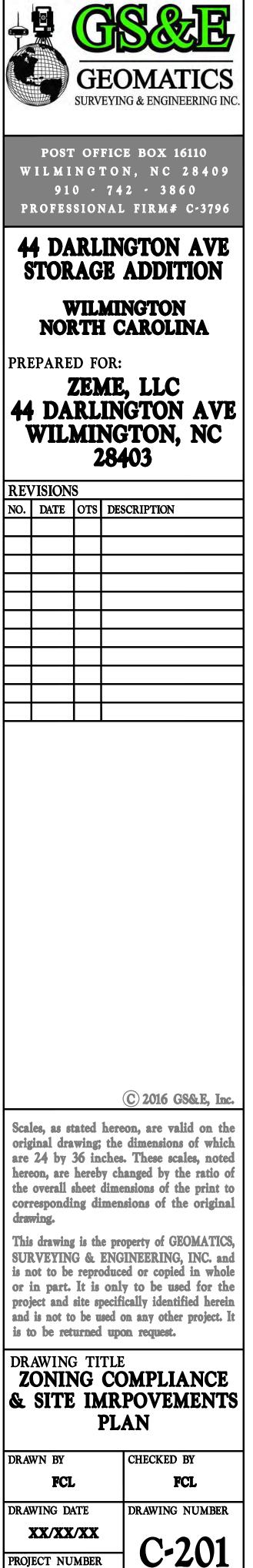


6 7 8 9 10 11 12							
	6	7	8	9	10	11	12

	7		
12	13	14	15

	CITY	OF	WILMINGTON	NOTES:
--	------	----	------------	--------

- PRIOR TO ANY CLEARING, GRADING OR CONSTRUCTION ACTIVITY, TREE PROTECTION FENCING SHALL BE INSTALLED AROUND PROTECTED TREES OR GROVES OF TREES. NO CONSTRUCTION WORKERS, TOOLS, MATERIALS, OR VEHICLES ARE PERMITTED WITHIN THE TREE PROTECTION FENCING.
- ANY TREES AND/OR AREAS DESIGNATED TO BE PROTECTED MUST BE PROPERLY BARRICADED WITH FENCING AND PROTECTED THROUGHOUT CONSTRUCTION TO INSURE THAT NO CLEARING, GRADING OR STAGING OF MATERIALS WILL OCCUR IN THOSE AREAS.
- NO EQUIPMENT IS ALLOWED ON SITE UNTIL ALL TREE PROTECTION 3. FENCING AND SILT FENCING IS INSTALLED AND APPROVED. PROTECTIVE FENCING IS TO BE MAINTAINED THROUGHOUT THE DURATION OF THE PROJECT, AND CONTRACTORS SHALL RECEIVE ADEQUATE INSTRUCTION ON TREE PROTECTION METHODS.
- 4. CALL TRAFFIC ENGINEERING AT 910–341–7888 FORTY–EIGHT (48) HOURS PRIOR TO ANY EXCAVATION IN THE RIGHT-OF-WAY.
- 5. ALL PARKING STALL MARKINGS AND LANE ARROWS WITHIN THE PARKING AREAS SHALL BE WHITE.
- 6. TACTILE WARNING MATS WILL BE INSTALLED ON ALL WHEELCHAIR RAMPS.
- 7. A UTILITY CUT PERMIT IS REQUIRED FOR EACH OPEN CUT OF A CITY STREET.
- 8. CONTRACTOR SHALL MAINTAIN ALL WEATHER ACCESS FOR EMERGENCY VEHICLES AT ALL TIMES DURING CONSTRUCTION.
- 9. NO OBSTRUCTIONS ARE PERMITTED IN THE SPACE BETWEEN THIRTY (30) INCHES AND TEN (10) FEET ABOVE THE GROUND WITHIN THE TRIANGULAR SIGHT DISTANCE.
- 10. ALL PROPOSED TREES TO BE AT LEAST 2.5-INCHES IN CALIPER. 11. ALL PAVEMENT MARKINGS IN PUBIC RIGHT-OF-WAY AND FOR
- DRIVEWAYS ARE TO BE THERMOPLASTIC AND MEET CITY AND/ OR NCDOT STANDARDS.
- 12. ALL SIGNS AND PAVEMENT MARKINGS IN AREAS OPEN TO PUBLIC TRAFFIC ARE TO TO MEET MUTCD STANDARDS.
- 13. ALL TRAFFIC CONTROL SIGNS AND MARKINGS OFF THE RIGHT-OF-WAY ARE TO BE MAINTAINED BY THE PROPERTY OWNER IN ACCORDANCE WITH MUTCD STANDARDS.
- 14. ANY BROKEN OR MISSING SIDEWALK PANELS, DRIVEWAY PANELS AND CURBING WILL BE REPLACED.



5 OF 8

NOT ISSUED FOR CONSTRUCTION

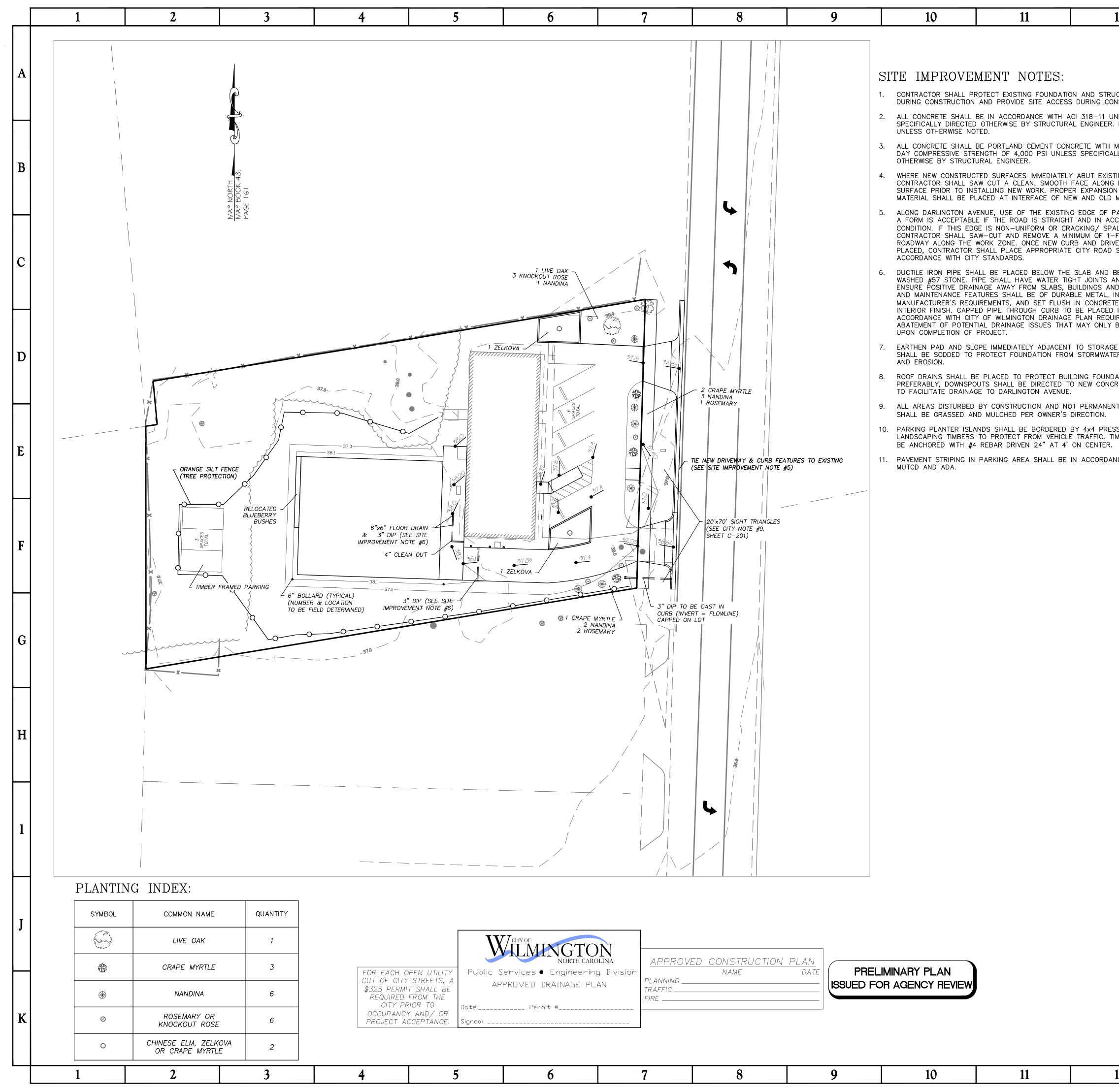


APPROVED DRAINAGE PLAN Date: Permit #	DRAWING TIT
Signed:	& SITE IM
APPROVED CONSTRUCTION PLAN NAME DATE PLANNING TRAFFIC FIRE	DRAWN BY FCL DRAWING DATE
20' 0 20' 40'	XX/XX/XX PROJECT NUMBER
	APPROVED CONSTRUCTION PLAN NAME DATE PLANNING TRAFFIC FIRE

14

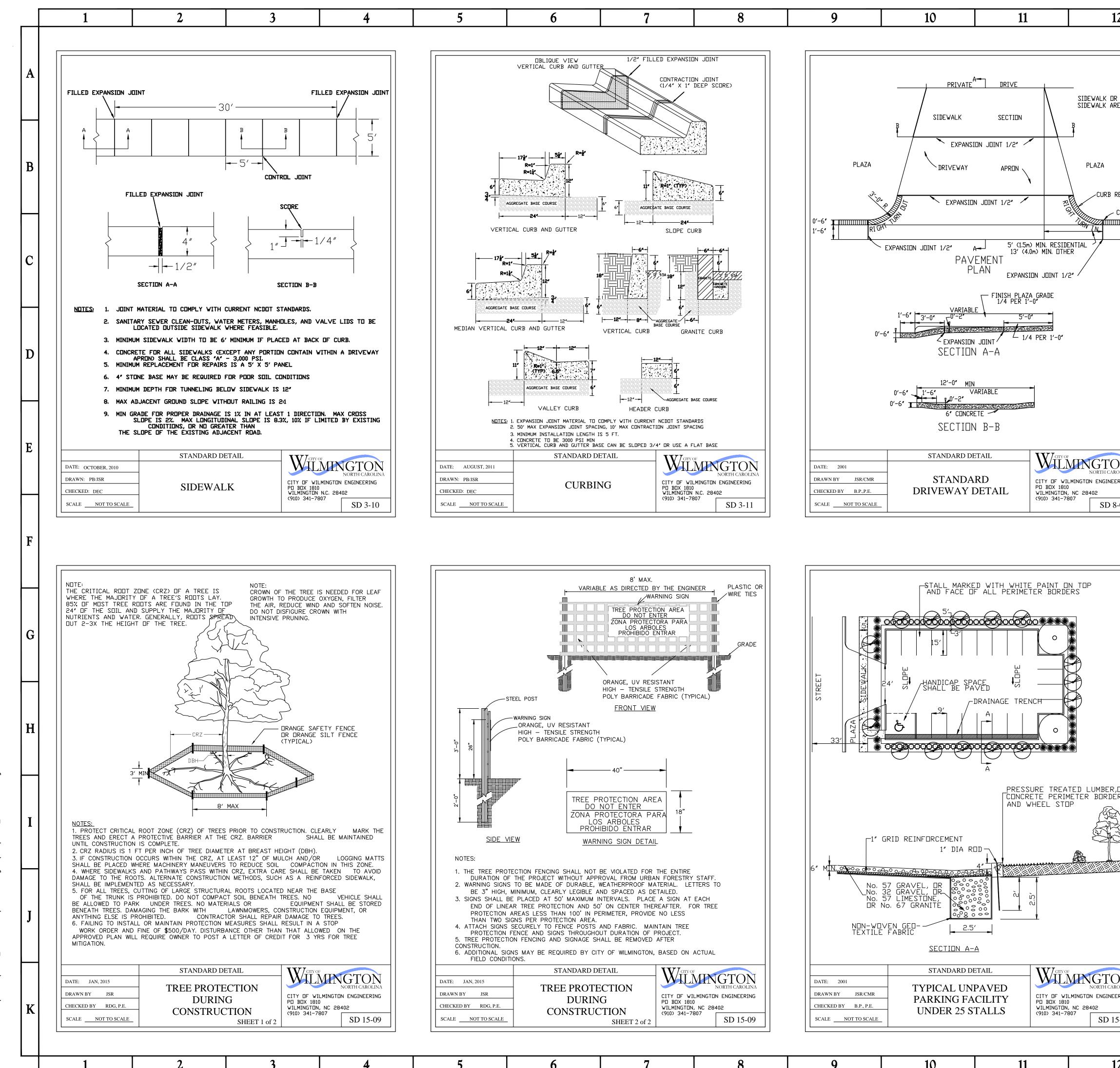
15

13

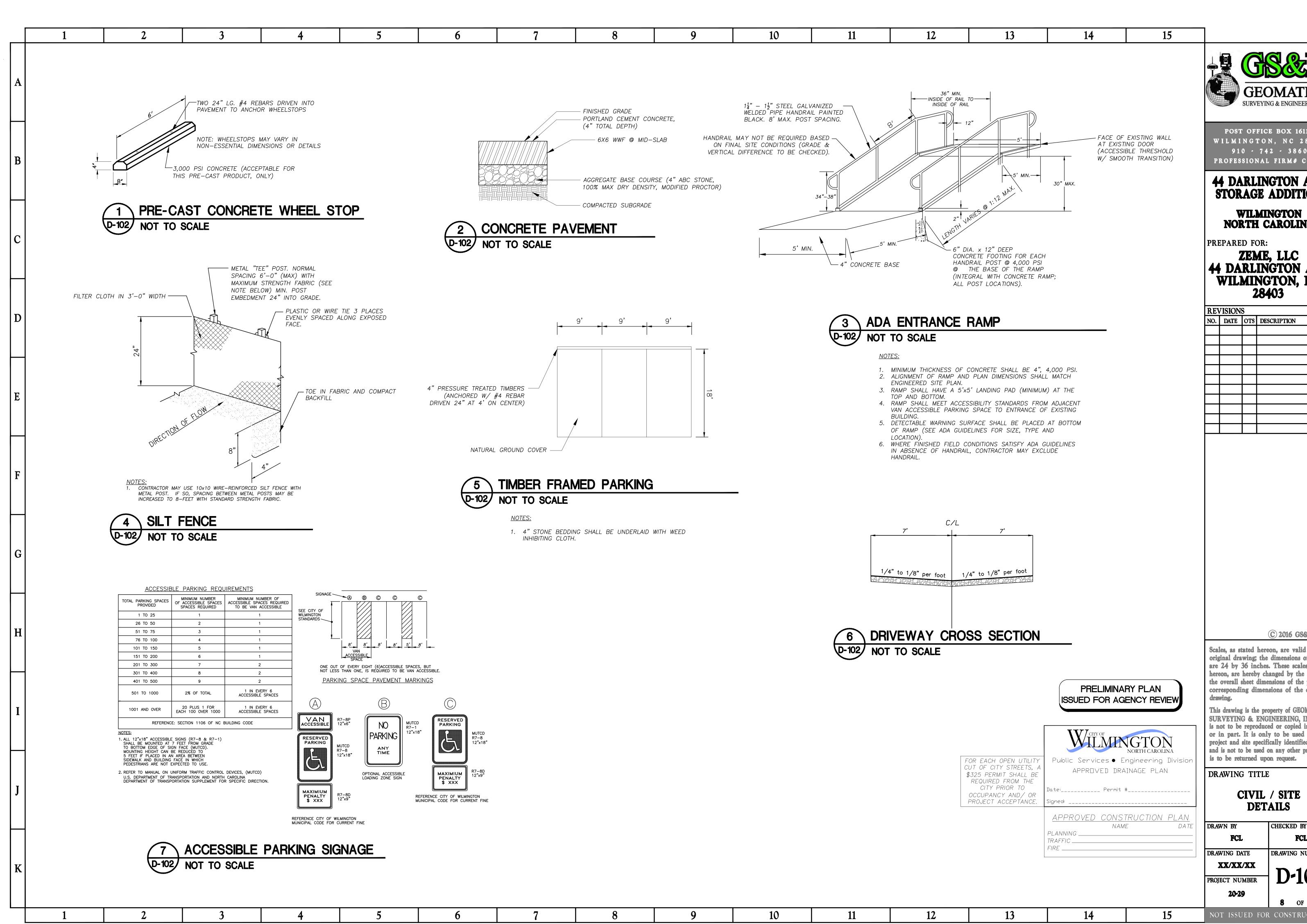


12	12	14	15	1		
12	13	14	15		6	
					G	NOCE
RUCTURES	GRADING NO					EOMATICS YING & ENGINEERING INC.
ONSTRUCTION. UNLESS R. BROOM FINISH	DISCREPANCIES TO	LL VERIFY ALL EXISTING GRA O ENGINEER. _EVATIONS ARE SHOWN AS F			SURVE	YING & ENGINEERING INC.
MINIMUM 28	CONTRACTOR MUS	ST MAKE ALLOWANCES FOR , CONCRETE SLABS, RAMPS,	THICKNESS OF SOD,			ICE BOX 16110 ON, NC 28409
ALLY STATED STING,	SECTIONS, TOP OI	LEVATIONS ARE TO TOP OF F CURB SHOULD BE IN ACCO LS. FLOW LINE OF CURB SHA	ORDANCE WITH CITY			742 · 3860 Al FIRM# C·3796
G EXISTING ON JOINT O MATERIAL.	OR "CATCH" CON GUTTER SHALL PF	SISTENT WITH EXISTING ROAD ROMOTE POSITIVE DRAINAGE.	WAY AND FLOW LINE OF			NGTON AVE
PAVEMENT FOR CCEPTABLE PALLING, -FOOT OF THE IVES ARE	CONSTRUCTION IS DISTURBED BY CO LIMIT OF CONSTRU	ALL ASSURE THE ENTIRE SITE GRADED TO DRAIN FREELY. DNSTRUCTION, WHETHER INSIE JCTED AREA, SHALL BE FINE GE AND SEEDED OR SODDED CE.	ALL UNPAVED AREAS DE OR OUTSIDE OF THE E GRADED TO ESTABLISH		WIL	E ADDITION INGTON CAROLINA
) SECTION IN BEDDED IN		L BE GRADED STEEPER THAN ICATED OTHERWISE.	N 3:1, UNLESS	PREPAR		
AND BE LAID TO ND SITE. INLETS INSTALLED PER TE WITH AN D IN UIREMENTS FOR		N REQUIREMEN	ITS:		ARLI MIN	IE, LLC NGTON AVE IGTON, NC
' BE REALIZED	1. <u>BUILDING FOUNDA</u>	<u>TION,</u> MATTER SHALL BE STRIPPED	AND REMOVED WITHIN	DEVISIO	_	8403
TER RUNOFF	A PERIMETER 5—F (MINIMUM 6—INCH	FEET WIDER THAN NEW CONS ES BELOW EXISTING GRADE).	STRUCTION FOOTPRINT	REVISIO		DESCRIPTION
DATIONS. CRETE DRIVEWAY		KFILL SHALL BE PLACED IN ACTED TO 95% MAX DRY DEI				
NTLY COVERED	NON-VIBRATORY LESS THAN 4" LIF	LL PROTECT EXISTING STRUC COMPACTION SHALL BE USE TS WHEN WORKING WITHIN 1	D AND FILL PLACED IN			
ESSURE TREATED TIMBERS SHALL	FILL SHALL BE PL	LACED TO AN ELEVATION TH	AT FACILITATES EARTHEN			
ANCE WITH	CONTRACTOR SHA PLANS AND MORE	ALL CROSS-REFERENCE STRU E RESTRICTIVE/ STRINGENT F				
	ENGAGE GEOTECH	ATERIAL IS ENCOUNTERED, C NICAL PROFESSIONAL AND R				
		H DOCUMENTED DIRECTION. NCRETE PAVING, SLABS & W	ALKS			
	A PERIMETER 1-F	MATTER SHALL BE STRIPPED OOT WIDER THAN NEW CONS ES BELOW EXISTING GRADE).	STRUCTION FOOTPRINT			
		DE SHALL REMAIN UNDISTUR JECTED TO EXPECTED LOADS				
	CONTRACTOR SHA SUBGRADE AND R	LE SUBGRADE MATERIAL IS E ALL CUT A MINIMUM OF 24-1 REPLACE WITH SUITABLE STR TORY COMPACTION TO 100%	NCHES BELOW UCTURAL FILL IN 6-INCH			
	NON-VIBRATORY LESS THAN 4" LIF	ALL PROTECT EXISTING STRUC COMPACTION SHALL BE USEI FTS WHEN WORKING WITHIN 1	D AND FILL PLACED IN			
	STRUCTURES.					
						() 2016 OSA E L
						C 2016 GS&E, Inc.
				are 24 by hereon, ar the overal	y 36 inc e hereby l sheet d	the dimensions of which hes. These scales, noted changed by the ratio of imensions of the print to nensions of the original
						property of GEOMATICS,
				is not to l or in par project and and is not	be reprod t. It is d d site spo to be us	NGINEERING, INC. and duced or copied in whole only to be used for the ecifically identified herein ed on any other project. It upon request.
				DRAWIN GRAD	ING TIT	
				DRAWN BY		CHECKED BY FCL
				DRAWING	DATE	DRAWING NUMBER
			20' 40'	XX/X PROJECT N	X/XX UMBER	- C-241
		SCALE: $1" =$	20'	20	29	6 OF 8

					6	OF	8
12	13	14	15	NOT ISSUED FOF	R CONS	TRUC	TION



6		7	8	9		10		11	12	13	14	15	7	
~	1	•			I	~~			· · · · · · · · · · · · · · · · · · ·		1 ~ 1	1 ~~		Q.Q.IP
DBLIQUE VIEW RTICAL CURB AND GUT	1/2"	FILLED EXPANS	SION JOINT TION JOINT ″ DEEP SCORE)			I PRIV		DRIVE					GE	OMATICS
						SIDEWALK			SIDEWALK DR SIDEWALK AREA				MATHER A	ING & ENGINEERING INC
D-lt						B EXP	ansion join [.]		B				WILMINGTO	CE BOX 16110 N, NC 28409
r 5 <u>3</u> , K=r R=1 ⁴ 12"		T			PLAZA		ΫY		PLAZA				PROFESSIONA	42 - 3860 L FIRM# C-3796
TE BASE COURSE		11" R=1" (TYP) AGGREGATE BASE COURSI	6		3-0-P	EXPAN	ISION JOINT	1/2" / ?	CURB RETURN					NGTON AVE ADDITION
CURB AND GUTTER	'	2* <u> -</u> 24* SLOPE (&	•+ CURB + 6*+ + 6*+ 	0'-6" 1'-6"	RIGH	XPANSION JOINT 1/2"	A	5' (1.5m) MIN. RESII 13' (4.0m) MIN. DTH						INGTON CAROLINA
		6°	6 *				AVEMEN PLAN	EXPANSION JOINT 1.					PREPARED FOR	: E, LLC
								IISH PLAZA GRADE					44 DARLIN	IGTON AVE GTON, NC
AND GUTTER	12' 8 Vertical CI	BASE COURSE	- -6*- Panite curb		0'-6 "	EXPAN	SION JOINT/	5'-0" - 1/4 PER 1'-0"					28 REVISIONS	403
R=11 (TVP) 65	-	12*					ION A-A						NO. DATE OTS DI	ESCRIPTION
AGGREGATE BASE COURSE	,• 12″ HEA	ADER CURB	E BASE COURSE			0'-6" 1'-6" 0'-6" 0'-2'	VARIABLE							
ANSION JOINT MATERIAL TI MAX EXPANSION JOINT SPA MUM INSTALLATION LENGTH CRETE TO BE 3000 PSI MIN TICAL CURB AND GUTTER 1	ACING, 10′ MAX CON H IS 5 FT.	NTRACTION JOINT SP	PACING				ION B-B							
STANDARD			TY OF LMINGTON NORTH CAROLINA	DATE: 2001 DRAWN BY	ISD/CMD	STANDARI STANI			NORTH CAROLINA					
CURB	ING	CITY OF W PD BDX 18 WILMINGTD (910) 341-	WILMINGTON ENGINEERING BIO DN N.C. 28402 -7807 SD 3-11	CHECKED BY SCALE NOT	B.P.,P.E.	DRIVEWA		FT PD BDX 181	I, NC 28402					
	8' 1	 MAX.]					
	ABLE AS DIRECT	TED BY THE ENG WARNING SIGN DTECTION AREA OT ENTER	WIRE TIES			AND FACE	RKED WITH	H WHITE PAINT (PERIMETER BORD	IN TOP ERS					
	ZONA PRO LOS PROHIB	OTENTER OTECTORA PARA ARBOLES BIDO ENTRAR	GRADE		5				**					
POST		SILE STRENGTH CADE FABRIC (T`	YPICAL)	STREE	2 DEW	4' HANDICAP SHALL BE		GE TRENCH						
ING SIGN ANGE, UV RESISTANT H — TENSILE STRENG _Y BARRICADE FABRIC				33'					**					© 2016 GS&E, Inc.
-	40"						Ă		₹ ₩				original drawing; th are 24 by 36 inches	reon, are valid on the e dimensions of which es. These scales, noted changed by the ratio of
DC	PROTECTION NOT ENTER	<u>२ </u>	_					PRESSURE TREA CONCRETE PERI AND WHEEL ST			PRELIMINA		the overall sheet dim	nensions of the print to rations of the original
	PROTECTORA OS ARBOLES DHIBIDO ENTR RNING SIGN D	SAR	_		┌─1″ ₲₣	RID REINFORCEMENT				Г			SURVEYING & EN is not to be reprodu	roperty of GEOMATICS, GINEERING, INC. and ced or copied in whole
N FENCING SHALL NO PROJECT WITHOUT AF	T BE VIOLATED	FOR THE ENTIRE	E Ry Staff	6" MIN.		1″ DIA مړي وړو وړو وړو وړو وړو وړو وړو وړو وړو و					WILMIN De la	NORTH CAROLINA	or in part. It is on project and site speci	ly to be used for the fically identified herein on any other project. It
BE MADE OF DURABLE UM, CLEARLY LEGIBLE CED AT 50' MAXIMUM EE PROTECTION AND	, WEATHERPROC AND SPACED A I INTERVALS. P 50' ON CENTER	OF MATERIAL. LI AS DETAILED. PLACE A SIGN A ⁻ R THEREAFTER.	ETTERS TO					ດ໌ ມ໌ ບ		FOR EACH OPEN UTILITY CUT OF CITY STREETS, A \$325 PERMIT SHALL BE REQUIRED FROM THE	Public Services ● I APPROVED DR	AINAGE PLAN	DRAWING TITL	
S LESS THAN 100' IN PER PROTECTION AREA RELY TO FENCE POSTS AND SIGNS THROUGH NCING AND SIGNAGE	A. S AND FABRIC. HOUT DURATION	MAINTAIN TREE	E		N⊡N-W⊡VI TEXTILE I	EN GED-	2.5′	ŧ		OCCUPANCY AND/ OR	Date: Permit			ARD CITY TAILS
AY BE REQUIRED BY (STANDARD			n actual			<u>SECTION</u> STANDARI					APPROVED CONS	IE DATE	DRAWN BY FCL	CHECKED BY FCL
TREE PROT DURI	NG	CITY DF V PD BDX 18 WILMINGTD	NORTH CAROLINA WILMINGTON ENGINEERING 810 DN, NC 28402	DATE: 2001 DRAWN BY CHECKED BY		TYPICAL U PARKING	FACILIT	Y CITY OF W PD BDX 183 WILMINGTO	N, NC 28402		FIRE		DRAWING DATE	DRAWING NUMBER
CONSTRU	JCTION SHEET 2	(910) 341-	-7807 SD 15-09	SCALE NO	TO SCALE	UNDER 25) STALL	S (910) 341-7	SD 15-10				PROJECT NUMBER	D-101
6		7	8	9		10		11	12	13	14	15		7 OF 8



6	7	8	9	10	11	12

6	7	8	9	10	11	12

GEOMATICS SURVEYING & ENGINEERING INC POST OFFICE BOX 16110 WILMINGTON, NC 28409 910 - 742 - 3860 PROFESSIONAL FIRM# C-3796 **44 DARLINGTON AVE STORAGE ADDITION** WILMINGTON NORTH CAROLINA ZEME, LLC 44 DARLINGTON AVE WILMINGTON, NC 28403 NO. DATE OTS DESCRIPTION C 2016 GS&E, Inc. Scales, as stated hereon, are valid on the original drawing; the dimensions of which are 24 by 36 inches. These scales, noted hereon, are hereby changed by the ratio of the overall sheet dimensions of the print to corresponding dimensions of the original This drawing is the property of GEOMATICS, SURVEYING & ENGINEERING, INC. and is not to be reproduced or copied in whole or in part. It is only to be used for the project and site specifically identified herein and is not to be used on any other project. It is to be returned upon request. CIVIL / SITE

	FCL	FCL
	DRAWING DATE	DRAWING NUMBER
	XX/XX/XX	D-102
	PROJECT NUMBER	D-102
	20-29	
		8 OF 8
15	NOT ISSUED FOR	R CONSTRUCTION